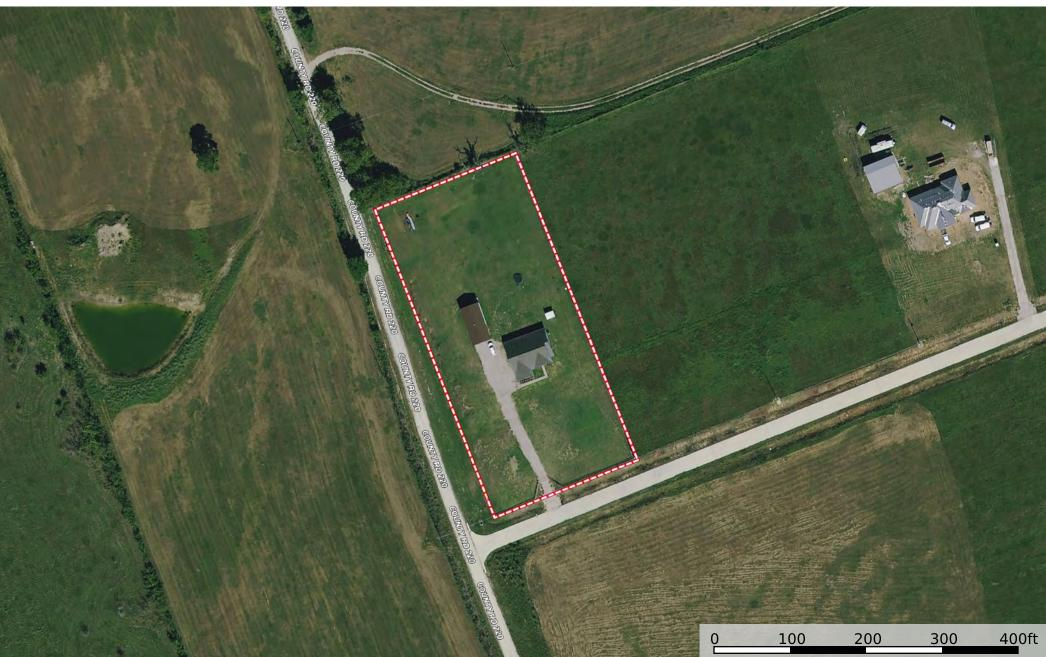
5498 Horseshoe Drive Texas, 2 AC +/-



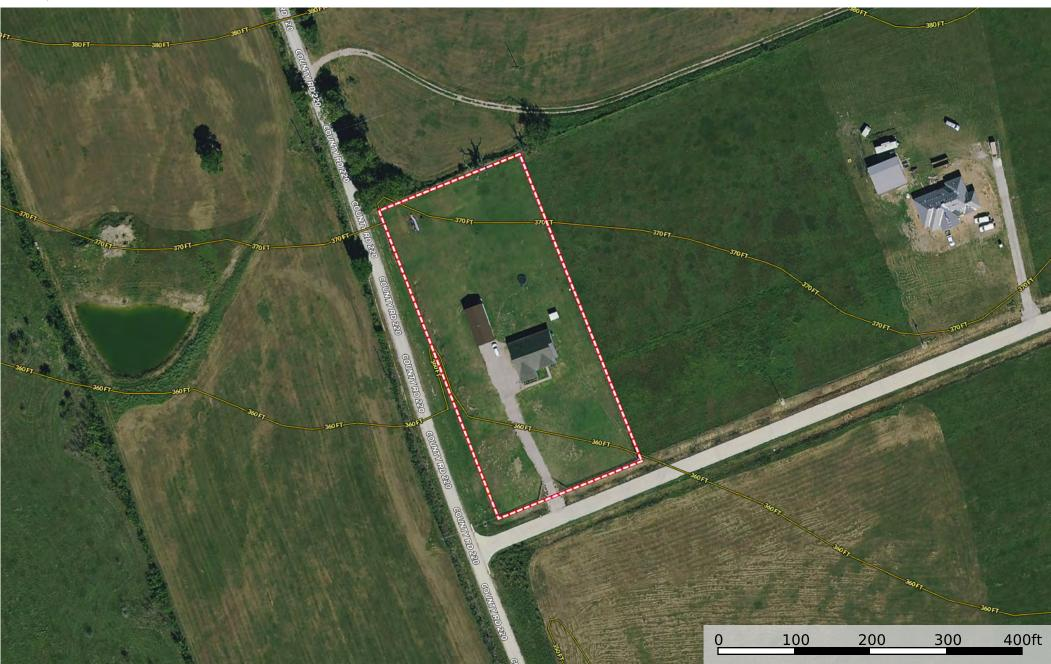


D Boundary



5498 Horseshoe Drive Texas, 2 AC +/-





D Boundary

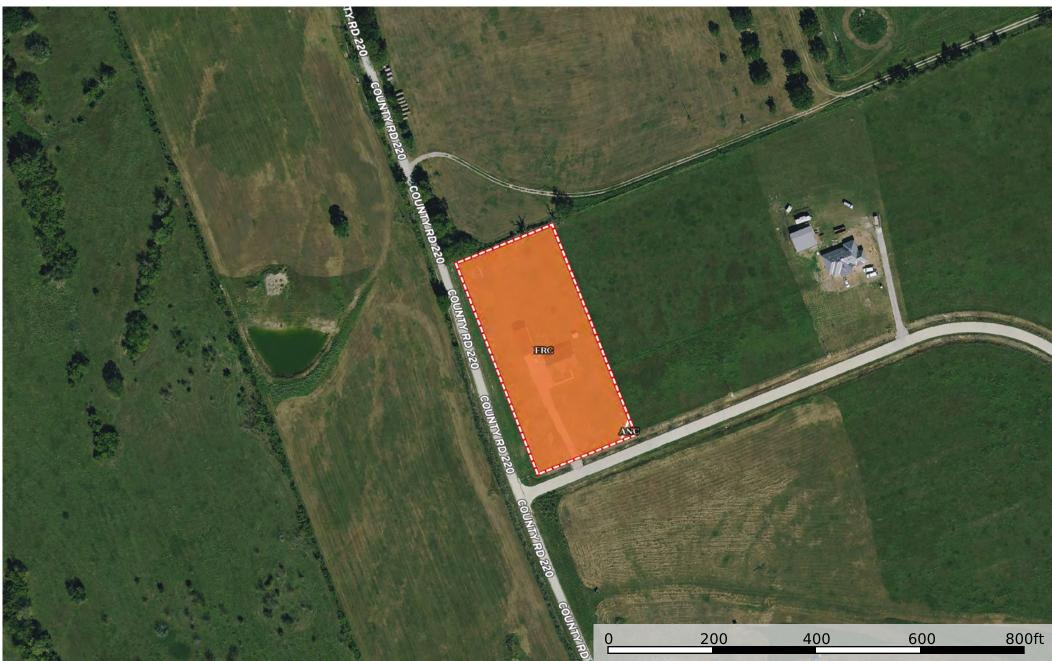












Boundary



|D Boundary 2.0 ac

SOIL CODE	SOIL DESCRIPTION		%	CPI	NCCPI	CAP
FrC	Frelsburg clay, 1 to 5 percent slopes		99.5	0	44	3e
AnC	Annona fine sandy loam, 1 to 5 percent slopes		0.5	0	55	4e
TOTALS		2.0(*)	100%	-	44.06	3.01

(*) Total acres may differ in the second decimal compared to the sum of each acreage soil. This is due to a round error because we only show the acres of each soil with two decimal.

Capability Legend

Increased Limitations and Hazards

Decreased Adaptability and Freedom of Choice Users

Land, Capability									
	1	2	3	4	5	6	7	8	
'Wild Life'									
Forestry									
Limited					+				
Moderate									
Intense			+						
Limited									
Moderate									
Intense									
Very Intense									

Grazing Cultivation

- (c) climatic limitations (e) susceptibility to erosion
- (s) soil limitations within the rooting zone (w) excess of water