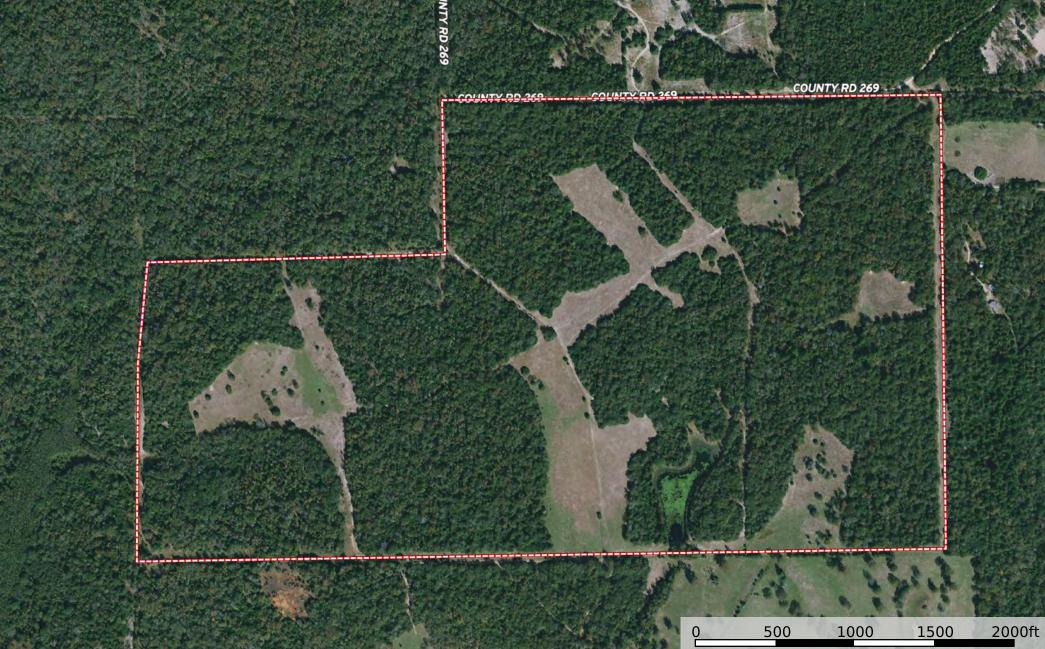
High Point Ranch Leon County, Texas, 290 AC +/-

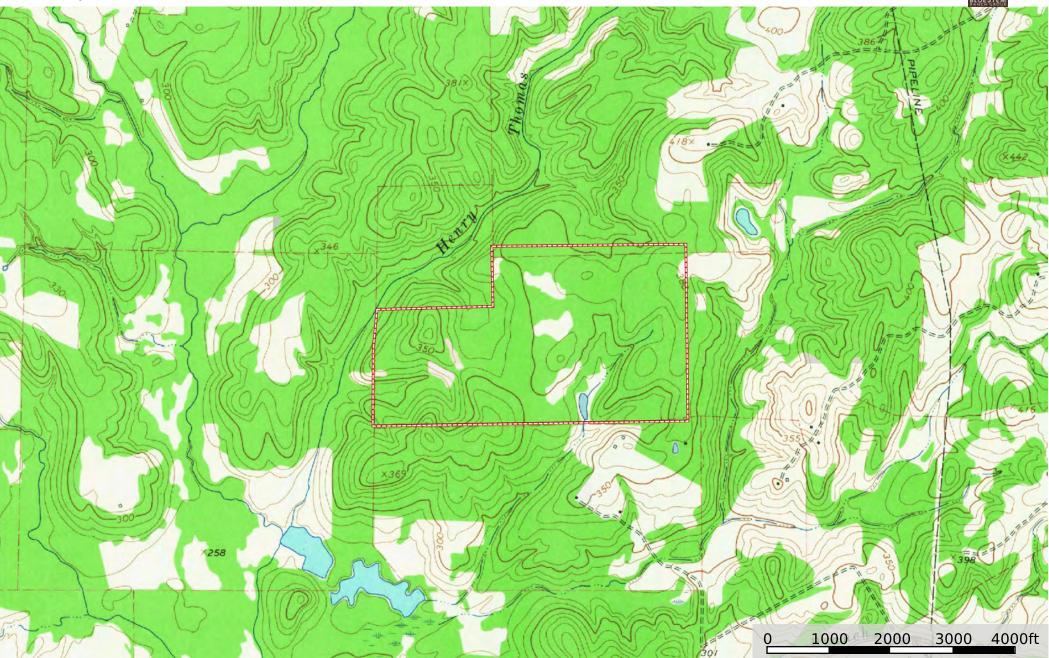




D Boundary





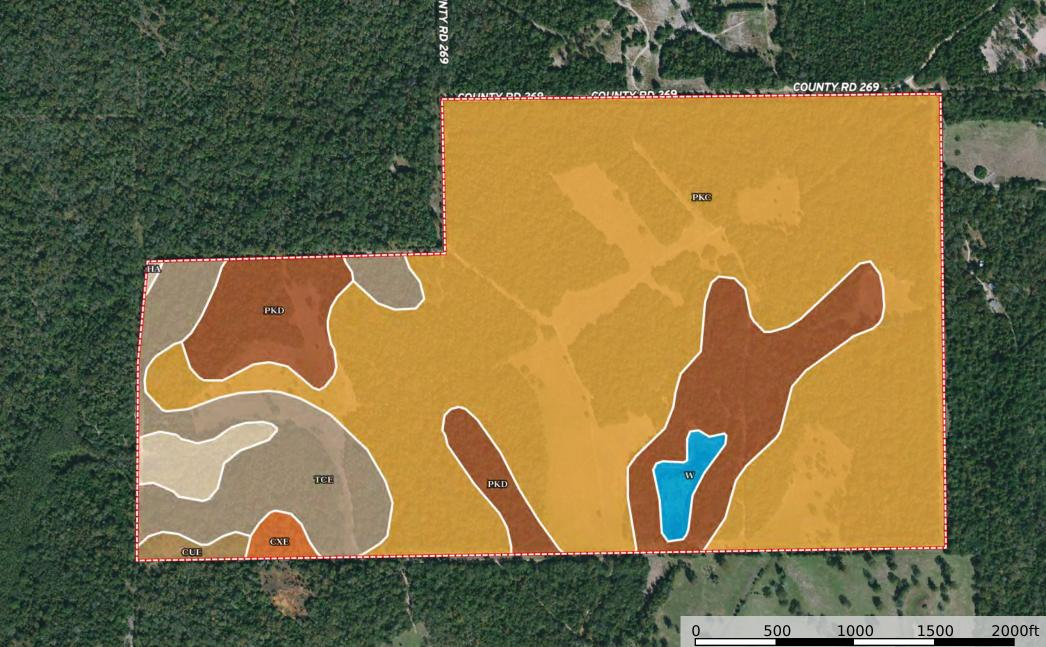


D Boundary



High Point Ranch Leon County, Texas, 290 AC +/-





Boundary



## | D Boundary 287.49 ac

SOIL CODE	SOIL DESCRIPTION	ACRES	%	CPI	NCCPI	CAP
PkC	Pickton loamy fine sand, 1 to 8 percent slopes	198.7 1	69.12	0	50	3s
PkD	Pickton loamy fine sand, 8 to 15 percent slopes	43.99	15.3	0	51	6e
TcE	Tenaha-Cuthbert complex, 8 to 20 percent slopes	31.41	10.93	0	51	6e
На	Hatliff fine sandy loam, frequently flooded	5.57	1.94	0	32	5w
W	Water	3.39	1.18	0	-	-
CuE	Cuthbert fine sandy loam, 5 to 20 percent slopes	2.24	0.78	0	59	6e
CxE	Cuthbert fine sandy loam, 5 to 20 percent slopes, stony	2.18	0.76	0	44	7s
TOTALS		287.5( *)	100%	-	49.35	3.89

(\*) Total acres may differ in the second decimal compared to the sum of each acreage soil. This is due to a round error because we only show the acres of each soil with two decimal.

## **Capability Legend**

Increased Limitations and Hazards

Decreased Adaptability and Freedom of Choice Users

Land, Capability									
	1	2	3	4	5	6	7	8	
'Wild Life'									
Forestry									
Limited					+				
Moderate									
Intense			+						
Limited									
Moderate									
Intense									
Very Intense									

## **Grazing** Cultivation

- (c) climatic limitations (e) susceptibility to erosion
- (s) soil limitations within the rooting zone (w) excess of water