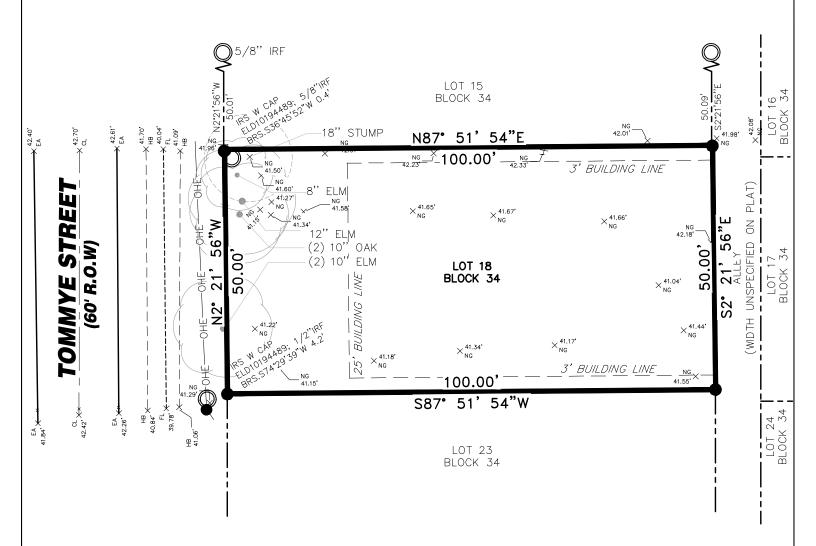
## **BOUNDARY SURVEY**

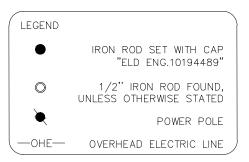
THE PROPERTY LOCATED AT 5612 TOMMYE STREET, HARRIS COUNTY, TEXAS, BEING LOT 18, BLOCK 34 OF HOLLEMAN'S SUBDIVISION, RECORDED IN HARRIS COUNTY, TEXAS, ACCORDING TO THE PLAT THEREOF RECORDED IN VOLUME 203, PAGES 600-601 OF THE DEED RECORDS, HARRIS COUNTY, TEXAS.

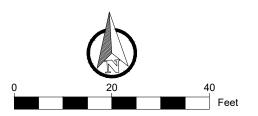
PANEL NO.: 480296 EFFECTIVE DATE: 01-06-2017

FIRM NO.: 48201C C0695M 70NF: FLOOD INFORMATION PROVIDED HEREON IS BASED ON SCALING THE LOCATION OF THE SUBJECT TRACT ON THE FLOOD INSURANCE RATE MAPS. THE INFORMATION SHOULD BE USED TO DETERMINE FLOOD INSURANCE RATES ONLY AND IS NOT INTENDED TO IDENTIFY SPECIFIC FLOODING CONDITIONS. WE ARE NOT RESPONSIBLE FOR THE F.I.R.M.'S ACCURACY.

- NOTES:
   PROPERTY SUBJECT TO TERMS, CONDITIONS AND EASEMENTS CONTAINED IN INSTRUMENT RECORDED: VOLUME 203, PAGES 600-601 DEED RECORDS, HARRIS COUNTY, TEXAS.
  BUILDING LINES PER CITY OF HOUSTON, UNLESS OTHERWISE STATED
- PROPERTY AS SHOWN IS BASED ON BEST AVAILABLE EVIDENCE USING IRON PINS FOUND, POSSESSIONS DEEDS AND TAX RECORDS. BEARINGS FOR SURVEY ARE BASED ON NAD83 TX S CENTRAL AND NAVD88 GPS OBSERVATIONS.







## . SURVEY FOR:

AMERITEX HOMES

PROPERTY ADDRESS:

5612 TOMMYE ST

SUBDIVISION/LOT - BLOCK

HOLLEMAN'S SUBD/LOT 18-BLOCK 34

DATE OF FIELD WORK: PROJECT NO .: DRAFTER: 6-14-2023 AMH23-0110 DM

ERIC L. DAVIS ENGINEERING, INC.

FIRM NO. 10194489 401 PINSON ROAD

Forney, Texas 75126 972/564-0592 Fax 972/564-6523 E-Mail ericdavis@eldengineering.com



PROPERTY SUBJECT TO SUBDIVISION COVENANTS, CONDITIONS AND RESTRICTIONS: I HEREBY CERTIFY THAT THIS SURVEY WAS MADE ON THE GROUND AND THAT THIS PLAT CORRECTLY REPRESENTS THE FACTS FOUND AT THE TIME OF SURVEY, SHOWING ANY IMPROVEMENTS FROM LEGAL DESCRIPTIONS SUPPLIED BY CLIENT. THIS SURVEY IS ONLY CERTIFIED AS TO BOUNDARY FOR THIS TRANSACTION ONLY. SURVEYOR DID NOT ABSTRACT PROPERTY. EASEMENTS, BUILDING LINES, ETC. SHOWN ARE AS IDENTIFIED BY THE TITLE COMMITMENT.

GF: <u>2370389SP</u>

FFF·MAY

11. Ho

OF NATIONAL INVESTORS
TITLE INSURANCE COMPANY

6/22/2023

HOLMES, REGISTERED PROFESSIONAL LAND SURVEYOR NO. 6482